REZ-24-11-18-00199 General Rezoning

Applicant: William Leiton

PID: 212823

Request: Generally rezone from (R-1) with

(US) overlay to (C-1) with (US)

overlay



BESSEMER CITY GASTONIA KINGS MOUNTAIN,

VICINITY MAP

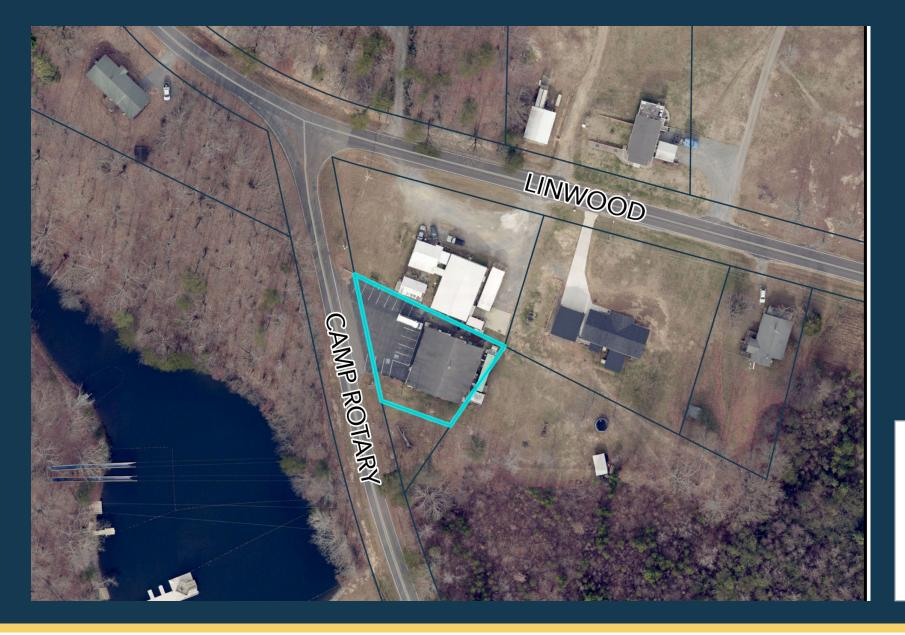


---- Roads

Municipalities

Subject Property

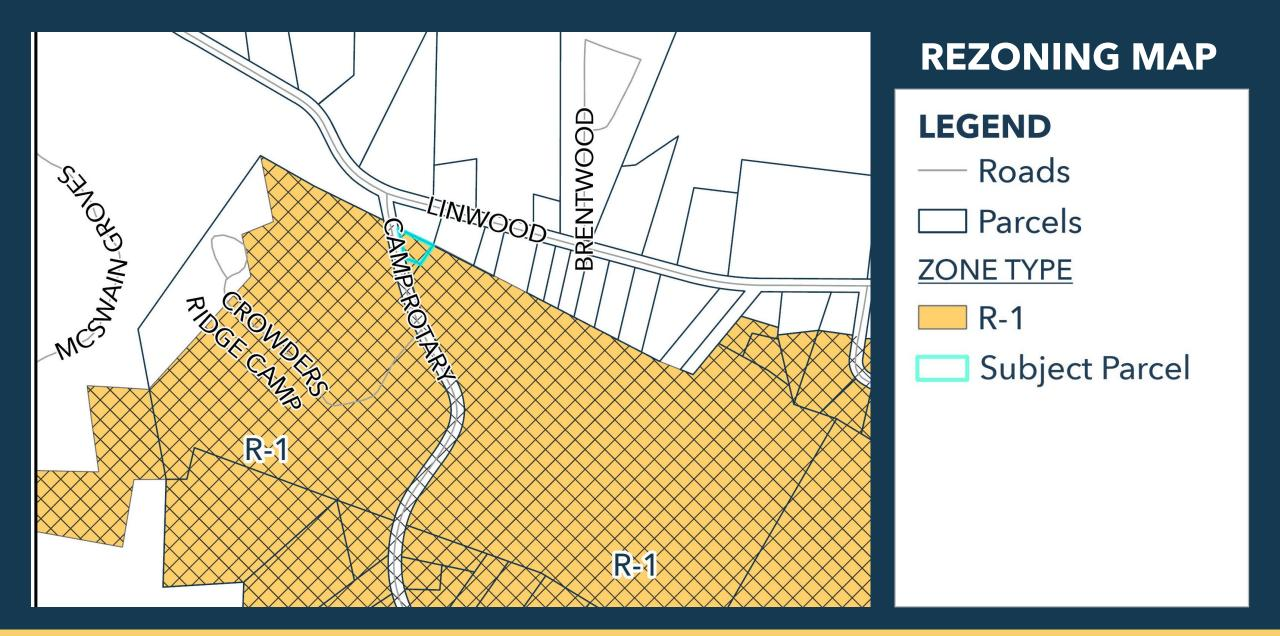




ORTHOPHOTO MAP

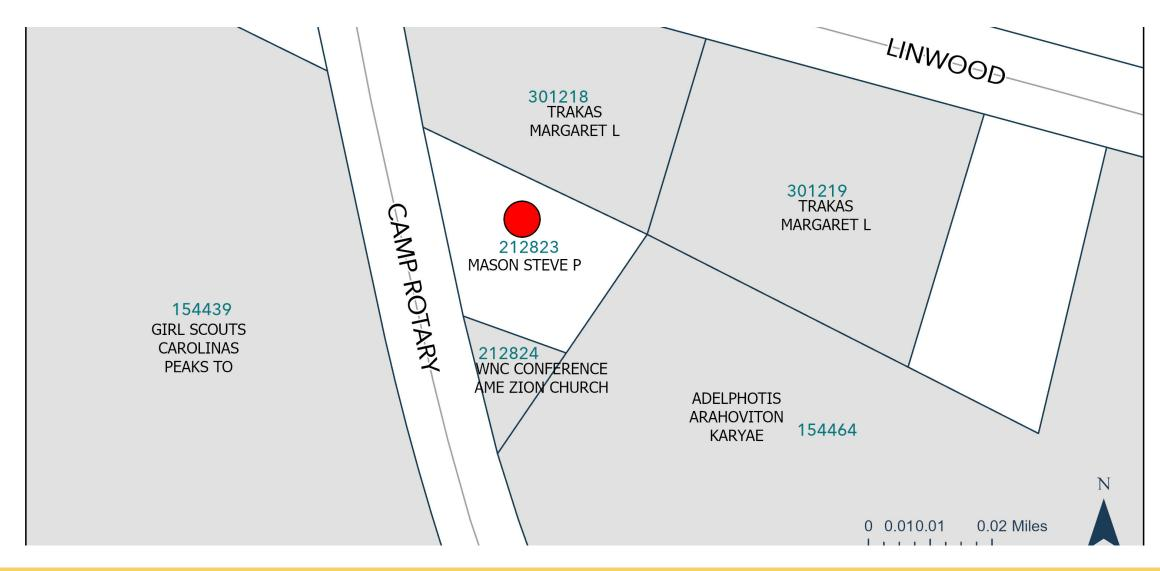
Subject Parcel
Property Parcels







SUBJECT & ADJACENT PARCELS





PROPERTY OWNERS INFORMATION

A	KPAR	WHOLE_ADDRESS	CURR_NAME1	CURR_NAME2	CURR_ADDR1	CURR_ADDR2	CURR_CITY	CURR_STATE	CURR_ZIPCODE
	212824	NO ASSIGNED ADDRESS	WNC CONFERENCE AME ZION CHURCH		C/O REV HENRY L HALL	2705 WYNEWOOD CT	GASTONIA	NC	28056
	154439	130 CAMP ROTARY RD	GIRL SCOUTS CAROLINAS PEAKS TO		3826 S NEW HOPE RD STE 4		GASTONIA	NC	28056
	154464	4227 LINWOOD RD	ADELPHOTIS ARAHOVITON KARYAE		C/O BESSIE VASTIS	PO BOX 2509	MATTHEWS	NC	28106
	301219	4427 LINWOOD RD	TRAKAS GEORGE THEO	TRAKAS MARGARET L	4427 LINWOOD ROAD		GASTONIA	NC	28052
	212823	111 CAMP ROTARY RD	MASON STEVE P	MASON MARIA	4210 SPRING VIEW DRIVE		DALLAS	NC	28034
	301218	4431 LINWOOD RD	TRAKAS GEORGE THEO	TRAKAS MARGARET L	4427 LINWOOD ROAD		GASTONIA	NC	28052



Utilities & Streets



Public Water & Private Septic



Camp Rotary Road - NCDOT



Overview

• **Small Area Plan:** Area 5 – Scenic Gaston/Southwest Gaston

Future Land Use
 Designation: Rural

