REZ-24-06-05-00182 General Rezoning

Applicant: Jonathan Wiley

PID: 166759

Request: General Rezoning request from (R-

1) Single Family Limited to (R-2)

Single Family Moderate

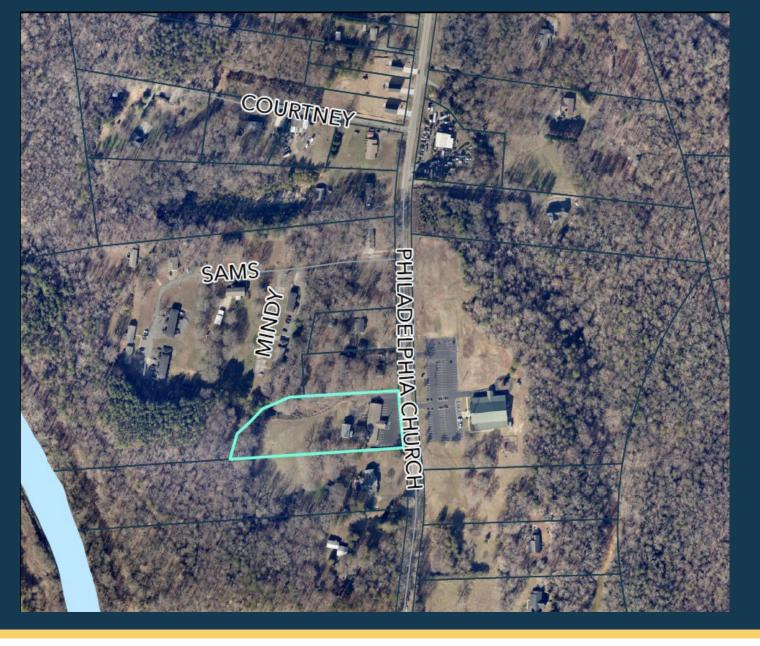


HIGH SHOALS **DALLAS** BESSEMER CIT

VICINITY MAP



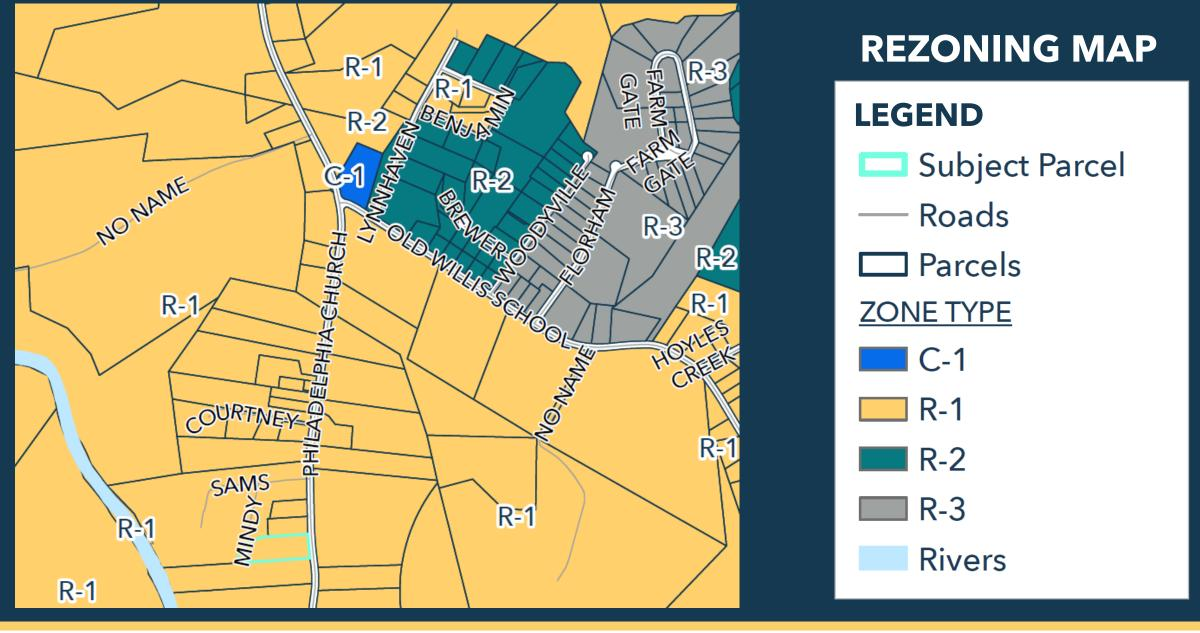




ORTHOPHOTO MAP

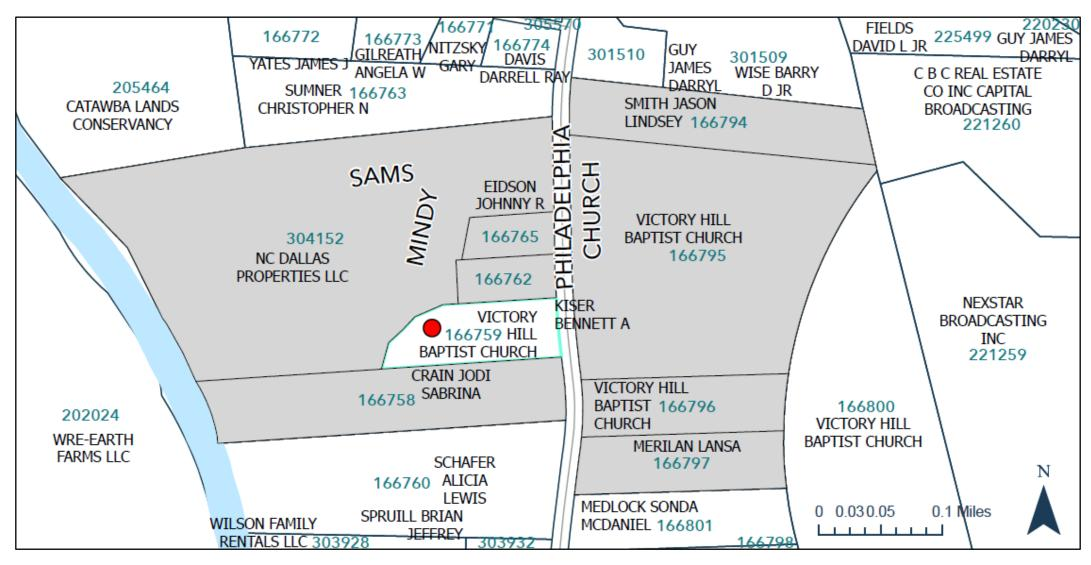
LEGEND				
	Subject Parcel			
	Property Parcels			







SUBJECT & ADJACENT PARCELS





PROPERTY OWNERS INFORMATION

PARCEL ID	NAME 1	NAME 2	ADDRESS	CITY	STATE	ZIP
166759	VICTORY HILL BAPTIST CHURCH		PO BOX 638	DALLAS	NC	28034
166758	CRAIN JODI SABRINA	CRAIN MARK DEWAYNE	2225 PHILADELPHIA CHURCH RD	DALLAS	NC	28034
166762	KISER BENNETT A	KISER KAELA R	2241 PHILADELPHIA CHRUCH ROAD	DALLAS	NC	28034
166765	EIDSON JOHNNY R	EIDSON JOYCE H	2249 PHILADELPHIA CHURCH RD	DALLAS	NC	28034
166794	SMITH JASON LINDSEY	SMITH SHANNON FRIDAY	2310 PHILADELPHIA CHURCH ROAD	DALLAS	NC	28034
166795	VICTORY HILL BAPTIST CHURCH		PO BOX 638	DALLAS	NC	28034
166796	VICTORY HILL BAPTIST CHURCH		PO BOX 638	DALLAS	NC	28034
166797	MERILAN LANSA		2228 PHILADELPHIA CHURCH RD	DALLAS	NC	28034
304152	NC DALLAS PROPERTIES LLC		138 FINGERBOARD ROAD	STATEN ISLAND	NY	10305



Utilities & Streets





Private Septic

NCDOT





Overview

- Area 2: North 321 Gaston
- Future Land Use: Rural
- TRC Comments
- Staff Recommendation

